

## **SCIENCE & TECHNOLOGY**

Journal homepage: http://www.pertanika.upm.edu.my/

## Distributions, Composition Patterns, Sources and Potential Toxicity of Polycyclic Aromatic Hydrocarbons (PAHs) Pollution in Surface Sediments from the Kim Kim River and Segget River, Peninsula Malaysia

# Mehrzad Keshavarzifard<sup>1,2\*</sup>, Mohamad Pauzi Zakaria<sup>3</sup>, Shahin Keshavarzifard<sup>4</sup> and Reza Sharifi<sup>2</sup>

<sup>1</sup>Environmental Forensics Research Center, Faculty of Environmental Studies, Universiti Putra Malaysia, 43400 UPM, Serdang, Selangor, Malaysia

<sup>2</sup>Department of Earth Sciences, Faculty of Sciences, Shiraz University, Shiraz 71454, Iran <sup>3</sup>Institute of Ocean and Earth Sciences, University of Malaya, 50603 UM, Kuala Lumpur, Malaysia <sup>4</sup>Department of Environmental Sciences, Faculty of Sciences, Zanjan University, Zanjan, Iran

## ABSTRACT

This study investigated distributions, composition patterns, sources and potential toxicity of polycyclic aromatic hydrocarbon (PAHs) pollution in surface sediments from the Kim Kim River and Segget River, Peninsular Malaysia. The samples were extracted using Soxhlet extraction, purified using two-step silica gel column chromatography and then analysed by gas chromatography mass spectrometry (GC-MS). The total PAH concentrations ranged from 95.17 to 361.24 ng g<sup>-1</sup> dry weight (dw) and 330.09 to 552.76 ng g<sup>-1</sup> dw in surface sediments from the Kim Kim and Segget Rivers, respectively. Source type identification using PAH molecular indices and hierarchical cluster analysis (HCA) indicated that PAHs were mostly of pyrogenic origin, while in some stations petrogenic sources had a significant portion. A PAH toxicity assessment using sediment quality guidelines (SQGs), mean effect range-median quotient (M-ERM-Q), benzo[*a*]pyrene (BaP) equivalent concentration and BaP toxicity equivalent quotient (TEQ<sup>carc</sup>) indicated low probability of toxicity for both the Kim Kim and Segget Rivers. Moreover, the human health risk

assessment applying Cancer Risk<sub>ingestion</sub> and Cancer Risk<sub>dermal</sub> indicated that probabilistic health risk to humans via ingestion and dermal pathways from sediments of the Kim Kim and Segget Rivers can be categorised as low-to-moderate risk.

*Keywords:* Kim Kim River, Segget River, Malaysia, pollution sources, Polycyclic Aromatic Hydrocarbons (PAHs), sediment, ecological risk assessment, human health risk assessment

ARTICLE INFO

Article history: Received: 20 November 2016 Accepted: 09 November 2017

E-mail addresses:

mkf1759@yahoo.com (Mehrzad Keshavarzifard), mpauzi57@um.edu.my (Mohamad Pauzi Zakaria), shahinkf@yahoo.com (Shahin Keshavarzifard), rezasharifi@shirazu.ac.ir (Reza Sharifi) \*Corresponding Author

ISSN: 0128-7680 © 2018 Universiti Putra Malaysia Press.

## INTRODUCTION

Johor State is one of the most developed states of Malaysia (Alkhadher et al., 2016), located in the southern part of Peninsular Malaysia. It is connected to Singapore by the Straits of Johor. The population size and density of Johor State have increased continuously in the last two decades. In 2012, the population of Johor State rose from 2.76 million in 2000 to 3.46 million (increase over 25%) (DOSM, 2014a, 2014b). Increase in the population size and density, quick development (industrialisation, urbanisation, agriculture and aquaculture) and marine transportation in Johor State and along the coastal areas of the Johor Straits can result in comprehensive physical and chemical changes in the aquatic environment. Industrial development in the region has also resulted in increase in the usage of petroleum and its derivatives as sources of energy. As a consequence, petroleum hydrocarbon contaminants released into this environment became significant. The Kim Kim River and Segget River run through Johor State. Pollutants, including polycyclic aromatic hydrocarbons (PAHs), originating from anthropogenic activities such as petrol combustion, industrialisation and multiple diffuse sources in Johor State and the neighboring area are released into the rivers via dry and wet deposit, urban runoff and direct input. It was reported that the Segget River is grossly polluted by domestic sewage (Lye & Eng, 1988; Tung et al., 2013).

Polycyclic aromatic hydrocarbons (PAHs) are categorised as one of the most important classes of contaminants. They have two or more benzene rings with variable physicochemical properties (Neff, 1979). PAHs are widely distributed in diverse ecosystems, including freshwater and marine, and they have drawn significant attention due to their persistence and toxicity and mutagenic, teratogenic and carcinogenic effects (Cao et al., 2009).

Many studies have reported that urban and riverine runoff (Alkhadher et al., 2015; Lipiatou et al., 1997; Magam et al., 2015; Motelay-Massei et al., 2006) and atmosphere (Liu et al., 2007b; Tsai et al., 2002) are the two most important transportation pathways of contaminants of the aquatic environment. Hoffman et al. (1984) demonstrated that urban runoff comprised 71% HMW PAHs and 36% total PAHs input into Narragansett Bay. This is consistent with Oros et al. (2007), who suggested that 51% of total PAH in the San Francisco Bay was transported by storm water runoff. The sources of PAHs in urban runoff are wear of asphalt surfaces, abrasion of vehicle tires, car exhaust and used crankcase oils (Takada et al., 1991). Incomplete combustion derived PAHs emitted into the atmosphere from different sources enter the water column directly via dry and wet deposition or are indirectly deposited to the terrestrial environment and urban runoff; they include street dust and storm water discharge, which are finally transported to the aquatic ecosystem.

PAHs can originate from natural processes, but the major source of PAH input is generally from anthropogenic activities (Keshavarzifard et al., 2017a; Keshavarzifard and Zakaria, 2015; Keshavarzifard et al., 2015; Masood et al., 2016). As for pollution due to anthropogenic activities, the origins are classified as pyrogenic PAHs (from high temperature incomplete combustion of organic matter) and petrogenic PAHs (from fresh petroleum input). Nevertheless, pyrogenic PAHs i.e. incomplete combustion derived PAHs can be adsorbed or absorbed to airborne organic particles and moved long distances by wind and other atmospheric phenomena.

Due to lipophilic characteristic, PAHs are mostly partitioned with organic matter in the environment and undergo sedimentation (Keshavarzifard et al., 2017b); however, occasionally these contaminants are not partitioned with organic matter, which indicates existence of soot particles in sediments (Gustafsson & Gschwend, 1997). PAH compounds are associated with soot particles and transported in long-range atmospheric pathway (Pereira et al. 1999). Petrogenic PAHs (associated with particles containing organic carbon) and pyrogenic PAHs (partitioned with airborne particles) reach the surface layers of river and marine water columns and pass through the water columns and then settle down in the bottom sediments. It was reported that the sorption of hydrocarbons in sediments is influenced largely by the content of organic carbons, particle size distribution and the octanol-water partition coefficients of the pollutant (Gustafsson et al., 1996). This statement is consistent with those reported by Karickhoff and Brown (1978) and Karickhoff et al. (1979). It was suggested that petroleum hydrocarbons deposited in sediments are more likely to partition into porewater than pyrogenic PAHs associated with soot particles (McGroddy & Farrington, 1995). Usually HMW PAHs i.e. 4-, 5- and 6-ring PAHs, which are heavier than LMW PAHs i.e. 2- and 3-ring PAHs, are placed in the centre of the particles and the LMW PAHs are placed around the particles and become heavier and then undergo sedimentation. Pyrogenic and petrogenic PAHs release into the river and marine ecosystems and then undergo dispersion, evaporation, settlement in the sediments, weathering, chemical changes, photooxidation and microbial degradation (bacteria and fungus) in short- and long-term periods (Aldarondo-Torres et al., 2010; Irwin, 1997; Mai et al., 2002; Neff, 1979; Ünlü et al., 2010).

The objectives of this study were: (a) to assess the concentration and distribution of 16 USEPA PAHs in surface sediment from the Kim Kim and Segget Rivers; (b) to identify the PAH sources using molecular indices; (c) to evaluate the toxicity potency and human health risk of PAHs. The results of this research in conjunction with long-term study of PAHs in the Malacca and Johor Straits enrich our knowledge of the distribution and pathways of PAHs in this region and introduce useful information about PAH pollution in order to improve regulations and consequently the environmental quality of the study area.

## METHODOLOGY

### Sampling

In May 2013, six surfacial sediment samples (0-4 cm) were collected from the Kim Kim and Segget Rivers using an Ekman Dredge sampler. The location of the sampling stations are shown in Figure 1 and Table 1. The top 4 cm of surface layer was carefully removed to identify modern input. After separating the organisms and shell debris from sediments at each sampling station, the samples were immediately placed in previously cleaned aluminum containers and Ziploc bags, and then stored in athe cooler box with dry ice. The samples were subsequently freeze-dried and stored at  $-20^{\circ}$ C before analysis.

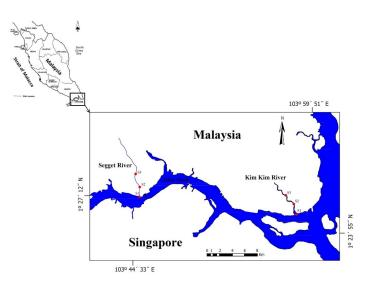


Figure 1. Location of sampling areas

Table 1Details of water quality data of sampling stations

| Sampling Location | Latitude<br>(°N) | Longitude<br>(°E) | DO (mg/l) | Turbidity<br>(NTU) | Temperature<br>(°C) | рН   |
|-------------------|------------------|-------------------|-----------|--------------------|---------------------|------|
| Kim Kim River S1  | 01° 25'          | 103° 58'          | 5.9       | 15                 | 29.8                | 7.55 |
| Kim Kim River S2  | 01° 20"          | 103° 58'          | 4.7       | 7.32               | 29.9                | 7.47 |
| Kim Kim River S3  | 01° 27'          | 103° 57'          | 6.54      | 8.6                | 20.3                | 7.27 |
| Segget River S1   | 01° 27'          | 103° 45'          | 4.5       | 42.3               | 29                  | 7.27 |
| Segget River S2   | 01° 27'          | 103° 45'          | 2         | 54.8               | 28                  | 7.63 |
| Segget River S3   | 01° 26'          | 103° 45'          | 3.4       | 48                 | 28.9                | 7.76 |

## **Extraction and Purification**

Each sediment sample was extracted, purified and fractionated according to the method explained in Zakaria et al. (2002). In summary, hydrocarbons were extracted by Soxhlet Apparatus using 200 mL dichloromethane (DCM) for 10 h. A volume of 50  $\mu$ L of 10  $\mu$ g g<sup>-1</sup> surrogate internal standards (SIS), namely naphthalene-d<sub>8</sub>, anthracene-d<sub>10</sub>, chrysene-d<sub>12</sub>, and perylene-d<sub>12</sub>, were added to the sample aliquot before extraction. The SIS compounds wereare used for recovery verification. The extraction was purified and fractionated through first- and second-step silica gel column chromatography. The extract was rotary evaporated and sulfur interference was removed using activated copper. The extract was allowed to pass through a silica gel column containng 5% H<sub>2</sub>O-deactivated silica gel to purify non-polar compounds such as hydrocarbons. The hydrocarbon compounds (alkanes, hopanes, linear alkyl benzenes (LABs), PAHs and many more) were fractionated using a fully activated silica gel column (0.47 cm i.d × 18 cm height). A volume of 16 mL rinsing solution (hexane-DCM 3:1 v/v) was added. The

amunt of PAH fraction was further reduced by rotary evaporator and a gentle stream of pure  $N_2$  gas. The final fraction was then adjusted to 200 µL with isooctane containing a 10-ppm internal injection standard (IIS), p-terphenyl-d<sub>1</sub>Analysis of PAHs was performed by GC-MS Shimadzu QP5050A model and a BPX-5MS fused-silica capillary column (30 m by 0.25 mm i.d., 0.25-µm film thickness). The oven temperature was ramped from 60 to 260°C at 6° min<sup>-1</sup>, and then held for 15 min. An aliquot 1 µL of purified sample was injected into the GC-MS injector. The oven temperature started at 70°C for 2 min with a ramp of 30°C.min-1 until 150°C. The temperature was further increased to 310°C with an increasing rate of 4°C.min<sup>-1</sup> for 15 min. The 16 PAHs detected in sequence were as follows: naphthalene (Nap), acenaphthylene (Acy), acenaphthene (Ace), fluorene (Fl), phenanthrene (Phe), anthracene (Ant), fluoranthene (Fluo), pyrene (Py), benzo[*a*]anthracene (BaA), chrysene (Chr), benzo[*b*]fluoranthene (BbF), benzo[*k*]fluoranthene (BkF), benzo[*a*]pyrene (BgP).

### **Total Organic Carbon (TOC) Analysis**

TOC content of sediment sample was identified using a LECO CR-412 carbon analyser. Carbonates were eliminated by 2 mL of 1 M HCL at 100°C overnight before TOC identification (Nelson & Sommers, 1996).

### **Quality Control and Assurance**

Quality control of sediment samples was applied to ensure the accuracy and precision of the analytical procedure. Surrogate internal standards were used to examine the recovery percentage of each sample. The recovery rates of 16 individual EPA PAHs ranged from 81% to 110%. Quantification of PAH compounds was processed based on external calibration curves using standard mixtures of PAH. Determination of target compounds was achieved based on matching target compound ionisation and retention times with the standard mixture of PAHs. Internal injection standard (p-terphenyl- $d_{14}$ ) was used for quantitation and identifying injection error. Procedural blanks were subjected for every batch of four samples; no contamination was detected in the analytical system and glassware.

## **RESULTS AND DISCUSSION**

### **Distribution of PAHs in Surface Sediments**

Analytical results of the 16 EPA priority PAHs measured at different sampling stations are listed in Table 2. The total PAH concentrations varied from 95.17 to 361.24 ng g<sup>-1</sup> dry weight (dw) with a mean value of 218.1 ng g<sup>-1</sup> dw in sediments from the Kim Kim River and 330.09 to 552.76 ng g<sup>-1</sup> dw with a mean value of 437.5 ng g<sup>-1</sup> dw in sediments from the Segget River. Therein, the highest concentrations were determined at Station 1 (estuary) of both the Kim Kim and Segget Rivers and and lowest concentrations recorded at Station 3 (upstream) of the Kim Kim and Segget Rivers. PAHs normally partition to lipophilic particles in the water column and as transported downstream, more particles clump together to flocculate. As the particles reach the salinity regime in estuaries, they settle to the bottom sediment, which usually

increases the concentration of PAHs in sediments closer to an estuary. Moreover, tidal current might also influence the PAH distribution pattern. Baumard et al. (1998) categorised the PAHs levels in the aquatic environment from 0-100 (low), 100-1000 (moderate), 1000-5000 (high) and >5000 ng g<sup>-1</sup> (very high). According to this categorisation, the PAH levels can be classified as low-to-moderate in the Kim Kim River and moderate in the Segget River.

|                                | k         | Kim Kim River Se |           | Segget Rive | get River |           | <sup>k</sup> ERM | <sup>1</sup> TEL | <sup>m</sup> PEL | <sup>n</sup> TEF |       |
|--------------------------------|-----------|------------------|-----------|-------------|-----------|-----------|------------------|------------------|------------------|------------------|-------|
|                                | Station 1 | Station 2        | Station 3 | Station 1   | Station 2 | Station 3 | -                |                  |                  |                  |       |
| Nap                            | 18.38     | 6.17             | 6.63      | 33.68       | 55.41     | 34.16     | 160              | 2100             | 34.6             | 391              | 0.001 |
| Acy                            | 19.64     | 7                | 9.38      | 6.33        | 51.1      | 4.89      | 44               | 640              | 5.87             | 128              | 0.001 |
| Ace                            | 39.72     | 2.74             | 4.23      | 5.72        | 47.77     | 2.4       | 16               | 500              | 6                | 88.9             | 0.001 |
| Fl                             | 18.56     | 10.45            | 8.81      | 7.49        | 75.55     | 11.26     | 19               | 540              | 21.2             | 144              | 0.001 |
| Phe                            | 16.22     | 8                | 19        | 56.92       | 10.41     | 51.98     | 240              | 1500             | 86.7             | 544              | 0.001 |
| Ant                            | 36.27     | 23.26            | 0.82      | 4.26        | 51.47     | 9.55      | 85               | 1100             | 46.9             | 245              | 0.001 |
| Fluo                           | 84.52     | 18               | 7.8       | 55.92       | 9.96      | 14.38     | 600              | 5100             | 113              | 1494             | 0.01  |
| Ру                             | 90        | 17.31            | 12.43     | 52.1        | 16.19     | 10.72     | 665              | 2600             | 153              | 1398             | 0.001 |
| BaA                            | 14.54     | 30.8             | 2.73      | 47.3        | 3.22      | 0.61      | 261              | 1600             | 74.8             | 693              | 0.1   |
| Chr                            | 3.69      | 1.89             | 3.1       | 4.28        | 13.75     | 0.13      | 384              | 2800             | 108              | 846              | 0.01  |
| BbF                            | 3.59      | 15.63            | 7.7       | 44.51       | 2.15      | 0.4       | -                | -                | -                | -                | 0.1   |
| BkF                            | 2.1       | 7.19             | 1.27      | 10.99       | 25.28     | 46.1      | -                | -                | -                | -                | 0.1   |
| BaP                            | 4.55      | 24.23            | 2.31      | 84.39       | 28        | 53.88     | 430              | 1600             | 88.8             | 763              | 1     |
| InP                            | 2.25      | 11.46            | 1.28      | 54.91       | 5.9       | 15.5      | -                | -                | -                | -                | 0.1   |
| DBA                            | 2.11      | 6.9              | 0.8       | 21.48       | 4.68      | 53.64     | 63               | 260              | 6.2              | 135              | 1     |
| BgP                            | 5.1       | 6.75             | 6.88      | 62.48       | 28.86     | 20.49     | -                | -                | -                | -                | 0.01  |
| <sup>a</sup> Total PAHs        | 361.24    | 197.78           | 95.17     | 552.76      | 429.7     | 330.09    | 4000             | 45000            | 1684             | 16770            | -     |
| <sup>b</sup> LMW PAHs          | 148.79    | 57.62            | 48.87     | 114.4       | 291.71    | 114.24    | 552              | 3160             | -                | -                | -     |
| °HMW PAHs                      | 212.45    | 140.16           | 46.3      | 438.36      | 137.99    | 215.85    | 1700             | 9600             | -                | -                | -     |
| <sup>d</sup> LMW/<br>HMW       | 0.7       | 0.41             | 1.1       | 0.26        | 2.11      | 0.53      | -                | -                | -                | -                | -     |
| °Py/Fluo                       | 1.06      | 0.96             | 1.59      | 0.93        | 1.63      | 0.75      | -                | -                | -                | -                | -     |
| fFluo/<br>(Fluo+Py)            | 0.48      | 0.51             | 0.39      | 0.52        | 0.38      | 0.57      | -                | -                | -                | -                | -     |
| <sup>g</sup> BaA/<br>(BaA+Chr) | 0.79      | 0.94             | 0.47      | 0.92        | 0.19      | 0.82      | -                | -                | -                | -                | -     |
| <sup>h</sup> InP/<br>(Inp+BgP) | 0.31      | 0.63             | 0.16      | 0.47        | 0.17      | 0.43      | -                | -                | -                | -                | -     |
| <sup>i</sup> TOC %             | 1.15      | 0.9              | 8.1       | 2.1         | 1.89      | 3.31      | -                | -                | -                | -                | -     |

# Table 2PAHs in surface sediments from the Kim Kim and Segget rivers

 $^{a}$ Total PAHs = Sum of the concentrations of 16USEPA PAHs;  $^{b}$ LMW PAHs = Sum of low molecular weight PAH concentrations from naphthalene to fluoranthene;  $^{c}$ HMW PAHs = Sum of high molecular weight PAH concentrations from pyrene, benzo[a] anthracene to benzo[ghi]perylene

<sup>d</sup>LMW/HMW = The ratio of low molecular weight PAHs to high molecular weight PAHs;  $^{P}$ /Fluo = The ratio of pyrene to fluoranthene;  $^{F}$ Iuo/Fluo+Py = The ratio of fluoranthene to fluoranthene + pyrene;  $^{B}$ BaA/(BaA+Chr) = The ratio of Benzo(a) anthracene to Benzo(a) anthracene + Chrysene;  $^{h}$ InP/(Inp+BgP) = The ratio of indeno(1,2,3-cd)pyrene to indeno(1,2,3-cd) pyrene+benzo(ghi)perylene;  $^{i}$ TOC = Total organic carbon

<sup>1</sup>ERL = Effects range-low value (Long et al. 1995); <sup>k</sup>ERM = Effects range-median value (Long et al. 1995); <sup>l</sup>TEL = Threshold effect levels (Macdonald et al. 1996); mPEL = Probable effect levels (Macdonald et al. 1996); "TEF = Toxic equivalency factor

The PAH concentrations in the Kim Kim River were compared with those of Zakaria et al. (2002), who found that PAH levels ranged from 37 to 41 ng g<sup>-1</sup> (Table 3), confirming an increase in the levels of PAHs. However, more investigation is needed to support this statement. Among the PAH levels in the Malaysian aquatic ecosystems (Table 3), the concentrations of total PAH in sediments from the Kim Kim and Segget Rivers are close to those in sediments from the Selangor (Masood et al., 2014), the Merambong and Muar (Vaezzadeh et al., 2015) and the Perlis aquatic ecosystems (Keshavarzifard et al., 2015). However, they are lower than those of the Prai (Keshavarzifard et al., 2014b) and the Klang Rivers (Keshavarzifard et al., 2015). In comparison with other aquatic ecosystems in the world, sediment contaminations by PAHs in the Kim Kim and Segget Rivers are comparable with those of developing countries and much lower than those of developed and fast developing countries (Table 3).

| Location                               | Total PAHs<br>(ng g <sup>-1</sup> ) | <sup>a</sup> n | <sup>b</sup> Contamination Level | References                   |
|--|-------------------------------------|----------------|----------------------------------|------------------------------|
| Boston Harbour, USA                    | 7300-358000                         | 16             | Very high                        | Wang et al., 2001            |
| Barcelona Harbour, Spain               | 1740-8420                           | 14             | High to very high                | Baumard et al., 1998         |
| Cape Cod, Massachusetts, USA           | 30000                               | 38             | Very high                        | Thorsen et al., 2004         |
| Guanabara Bay, Brazil                  | 91-8035                             | 20             | Low to very high                 | Meniconi et al., 2002        |
| Patos Lagoon Estuary,<br>Brazil        | 37-11779.9                          | 23             | Low to very high                 | Medeiros et al., 2005        |
| Rybinsk Reservoir, Russia              | 178-5203                            | 11             | High to very high                | Siddall et al., 1994         |
| Lake iznik, Turkey                     | 17-835                              | 12             | Low to moderate                  | Ünlü et al., 2010            |
| Bohai Sea, China                       | 0.14-10757                          | 16             | Low to very high                 | Zeng et al., 2013            |
| Hyeongsan River, Korea                 | 5.30-7680                           | 16             | Low to very high                 | Koh et al., 2004             |
| Iranian coast of the Persian<br>Gulf   | 93-4077                             | 15             | Low to high                      | Mirza et al., 2014           |
| Gorgan Bay, Caspian Sea,<br>Iran       | 107.9-516                           | 16             | Moderate                         | Araghi et al., 2014          |
| Jakarta Bay, Indonesia                 | 191-1252                            | 18             | Moderate to high                 | Rinawati et al., 2012        |
| Rivers and Estuary of Thailand         | 6-8399                              | 11             | Low to very high                 | Boonyatumanond et al., 2006  |
| Kim Kim River and<br>Estuary, Malaysia | 37-41                               |                | Low                              | Zakaria et al., 2002         |
| Penang Estuary, Malaysia               | 924                                 |                | Moderate                         |                              |
| Malacca River (1998),<br>Malaysia      | 494                                 | 15             | Moderate                         |                              |
| Klang Estuary, Malaysia                | 19-431                              |                | Low to moderate                  |                              |
| Johor Bahru Coast,<br>Malaysia         | 239                                 |                | Moderate                         |                              |
| Chini Lake, Malaysia                   | 248-8098                            | 16             | Moderate to high                 | Bakhtiari et al., 2009       |
| Prai River, Malaysia                   | 1102-7938                           | 16             | High to very high                | Keshavarzifard et al., 2014b |
|  |                                     |                |                                  |                              |

Comparison of PAH concentrations in surface sediments of different worldwide locations and this study

Table 3

| Malacca River, Malaysia        | 716-1210          | 16 | Moderate to high      |                                |
|--------------------------------|-------------------|----|-----------------------|--------------------------------|
| Merambong River,<br>Malaysia   | 38.6-122.8        | 16 | Low to moderate       | Vaezzadeh et al., 2015         |
| Muar River, Malaysia           | 15.5-165.7        |    | Low to moderate       |                                |
| Selangor River, Malaysia       | 563-1037          | 16 | Moderate to high      | Masood et al., 2014            |
| Perlis River, Malaysia         | 225.5-293.9       |    | Moderate              | Keshavarzifard et al., 2015    |
| Kedah River, Malaysia          | 195.2-481.2       |    | Moderate              |                                |
| Merbok River, Malaysia         | 791.2-1995.4      | 16 | Moderate to high      |                                |
| Perak River, Malaysia          | 231.2-426.7       |    | Moderate              |                                |
| Klang River, Malaysia          | 3803.2-<br>7442.7 |    | High to very high     |                                |
| Port Dickson, Malaysia         | 481.3-976.6       |    | Moderate              | Keshavarzifard & Zakaria, 2015 |
| Johor Bahru Coast,<br>Malaysia | 650.5-1441.2      | 16 | Moderate to high      | Keshavarzifard et al., 2016    |
| Malacca Strait, Malaysia       | 357.1-6257.1      | 16 | Moderate to very high | Keshavarzifard et al., 2017d   |
| Kim Kim River, Malaysia        | 95.17-361.24      | 16 | Low to moderate       | This study                     |
| Segget River, Malaysia         | 330.09-<br>552.76 |    | Moderate              | This study                     |

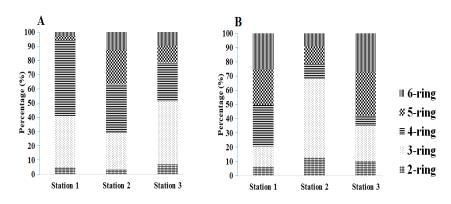
Table 3 (continue)

<sup>a</sup>Number of PAH compounds; <sup>b</sup>Scale of level of contamination: low: 0-100; moderate: 100-1000; high: 1000-5000; very high: >5000 (Baumard et al., 1998)

### **Determination of PAHs Sources Based on PAH Composition**

Many investigations have confirmed that based on the characteristics of PAH composition and distribution pattern, the sources of anthropogenic PAHs can be distinguished (Keshavarzifard et al., 2017d; Liu et al., 2009; Vaezzadeh et al., 2014; Zakaria et al., 2002). Of anthropogenic PAHs, the incomplete combustion sources such as vehicle exhaust, domestic heating with coal and biomass burning contain predominantly HMW PAHs including 4-, 5- and 6-ring PAH compounds or pyrogenic PAHs, whereas the uncombusted sources (e.g. crude and fuel oil) contain predominantly LMW PAHs, including 2- and 3-ring PAH compounds or petrogenic PAHs (Bouloubassi et al., 2012; Irwin, 1997; Mai et al., 2002; Zakaria et al., 2002). In Stations 1 and 2 of the Kim Kim River, 4-ring PAHs had the highest portion of PAHs followed by 3-ring PAHs (Figure 2). In Station 3 of the Kim Kim River, 3-ring PAH had the highest portion, followed by 4-and 3-ring PAHs, respectively. PAHs in Station 3 of the Segget River were dominated by 5-ring PAHs, followed by 6-ring ones (Figure 2). These results displayed that Stations 1 and 3 of the Segget River were significantly impacted by combustion-derived PAHs present in urban atmospheric particles, while Station 2 had received fresh petroleum

hydrocarbon. Based on the results, surface sediments from the Kim Kim and Segget Rivers showed that they contained both pyrogenic and petrogenic PAHs with pyrogenic PAHs dominating.



*Figure 2.* The composition pattern of PAHs by ring size in surface sediments from the Kim Kim River (A) and Segget River (B)

### **Determination of PAHs Sources Using Diagnostic Ratios**

The diagnostic ratios of PAHs such as Py/Fluo, Fluo/(Fluo+Py), BaA/(BaA+Chr) and InP/ (Inp+BgP) have been introduced as a useful tool to identify and assess the possible sources of PAHs (Keshavarzifard et al., 2014a; Qian et al., 2016; Yunker et al., 2002). For collected sediment samples of PAH isomer pair ratios, Py/Fluo was plotted against LMW/HMW and Fluo/(Fluo+Py) was plotted against BaA/(BaA+Chr) and InP/(Inp+BgP) to demonstrate the distribution of PAHs relative to their possible sources (Figure 3 and Figure 4). In general, a ratio of Py/Fluo > 1 indicates petroleum derivative PAHs, while a ratio < 1 suggests a dominance of combustion derivative PAHs (Sicre et al., 1987). Magi et al. (2002) reported that the ratio of LMW PAHs (2- and 3-ring PAHs) to HMW PAHs (4-, 5- and 6-ring PAHs) higher than 1 displays a pollution of petroleum contamination, while a ratio lower than 1 displays pyrogenicorigin PAHs. In this study, Py/Fluo ratios at Station 2 of the Kim Kim River and Stations 1 and 3 of the Segget River were lower than 1, indicating a dominance of pyrogenic PAHs. In the other stations, Py/Fluo ratios were lower than 1, suggesting a dominance of petroleum inputs (Table 2 and Figure 3). This is confirmed by the ratios of LMW/HMW, which were lower than 1 at all stations except Station 1 and 3 of the Kim Kim River and Station 2 of the Segget River (Table 2 and Figure 3).

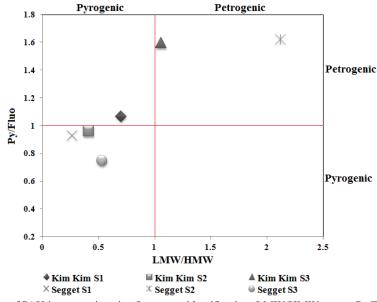
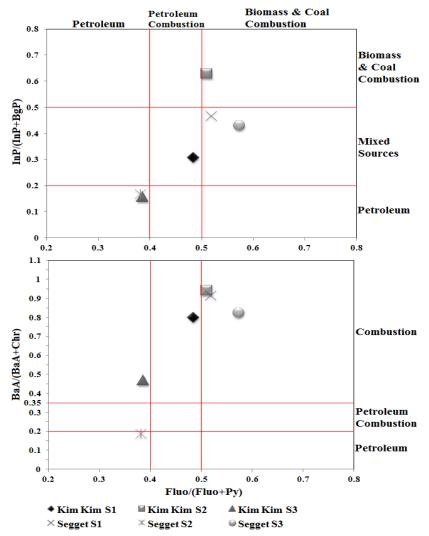


Figure 3. Plots of PAH isomer pair ratios for source identification: LMW/HMW versus Py/Fluo

Sediments with Fluo/(Fluo+Py) < 0.4 indicate petrogenic contamination, while Fluo/(Fluo+Py) > 0.5 suggests biomass and coal combustion origins and sediments with  $0.4 \leq Fluo/(Fluo+Py) \leq 100$ 0.5 indicate petroleum combustion sources (Yunker et al., 2002). Those PAHs in sediments with the ratio of InP/(InP+BgP) < 0.2 were mainly from petrogenic sources, while those with InP/(InP+BgP) = 0.2 were mainly from petrogenic sources, while those with InP/(InP+BgP) = 0.2(InP+BgP) > 0.2 were typical of combustion-derivative PAHs (Budzinski et al., 1997; Yunker et al., 2002). Moreover, BaA/(BaA+Chr) ratios lower than 0.2, from 0.2 to 0.35 and higher than 0.35 are used as an indicator of petroleum, petroleum/combustion and combustion sources, respectively (Yunker et al., 2002). In this study, the ratios of Fluo/(Fluo+Py) at Station 3 of the Kim Kim River and Station 2 of the Segget River were lower than 0.4, indicating dominance of petroleum input, while at Station 1 of the Kim Kim River the ratio was 0.48, suggesting petroleum combustion processes make a more significant contribution than petroleum. Other stations had Fluo/(Fluo+Py) ratios more than 0.5, indicating biomass and coal combustion origins (Table 2 and Figure 4). This was confirmed by the results of InP/(InP+BgP) ratios (Table 2 and Figure 4). The ratio of BaA/(BaA+Chr) at Station 2 of the Segget River was 0.19, indicating petroleum input could be the main source. The BaA/(BaA+Chr) ratios in other stations were more than 0.35, implying combustion derivative PAHs played a major role.

Overall, sediments from the Kim Kim and Segget Rivers were affected by both petrogenic and pyrogenic sources, with a greater contribution from pyrogenic sources. This is consistent with Keshavarzifard et al. (2014b) and Keshavarzifard et al. (2015), who suggested dominance of combustion derivative PAHs in sediments from the major rivers of Peninsular Malaysia. Our findings are also consistent with those of industrialised countries (Notar et al., 2001;

Pereira et al., 1999; Stout et al., 2004), where pyrogenic PAHs were reported as mainly being of PAH origin in aquatic ecosystems. For example, recent widescale studies of background anthropogenic hydrocarbons in surficial sediments collected from the Arc River, the Berre Lagoon and an industrialised urban river (Huveaune) in France using PAH ratios to identify the sources of PAHs affirmed the pyrogenic-origin background of PAHs (Kanzari et al., 2014; Kanzari et al., 2012). On the other hand, Zakaria et al. (2002) reported petrogenic sources as a major source in Malaysian aquatic ecosystems incluing the Kim Kim River, which is in contrast with the results of this study. It can be suggested that the origin of PAHs in the Kim Kim River has shifted from petrogenic to pyrogenic sources; however, more studies are needed to confirm these findings.



*Figure 4*. Plots of PAH isomer pair ratios for source identification: Fluo/(Fluo+Py) versus BaA/(BaA+Chr) and InP/(InP+BgP)

### Determination of PAH Sources Using Hierarchical Cluster Analysis (HCA)

Hierarchical cluster analysis (Wards clustering method using average linkage between groups and Squared Euclidean distance as measure interval for PAH data normalised by Z score transformation) in package cluster (Maechler et al., 2012) was carried out to identify possible sources of individual PAHs in the surface sediments from the Kim Kim and Segget Rivers. It was assumed that PAHs with chemical configuration or similar ring number would be clustered among the samples. The hierarchical diagram clustered the 16 individual PAHs into major groups based on the similarity of PAH fingerprints (Figure 5 and Figure 6).

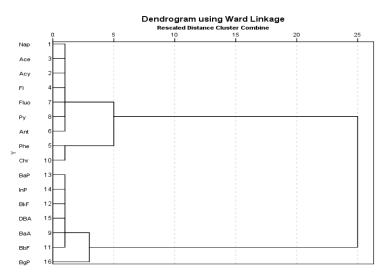


Figure 5. Hierarchical dendrogram for 16 individual PAHs in sediment from the Kim Kim River

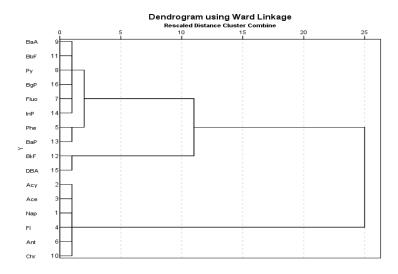


Figure 6. Hierarchical dendrogram for 16 individual PAHs in sediment from the Segget River

Pertanika J. Sci. & Technol. 26 (1): 95 - 120 (2018)

For PAHs in the Kim Kim River, cluster analysis led to four major groups. Group 1 included Nap, Ace, Acy, Fl, Fluo, Py and Ant, which belong mainly to lower molecular weight PAHs. Lower molecular PAHs including Nap, Acy, Ace, Fluo and Ant have been reported as markers of spills or crude oil leaks. Also, these compounds can be used as markers for low-temperature pyrogenic processes such as biomass combustion of straw and firewood (Jenkins et al., 1996; Yang et al., 2006; Zhang et al., 2008). As a result, Group 1 was believed to be mixed sources of PAHs derived from petroleum pollution and incomplete combustion of biomass. Group 2 included Phe and Chr, which can be identified as the markers of coal combustion source (Sofowote et al., 2008). The third group included BaP, InP, BkF, DBA, BaA and BbF. This group could be selected to represent emissions from vehicles because it aggregated mainly PAHs of higher molecular weight. Group 4 contained BgP, which identified as a tracer of gasoline emission (Harrison et al., 1996; Li & Kamens, 1993; Miguel & Pereira, 1989). The gasoline- and diesel-fuelled traffic on the road and boats in the study area may have contributed to these groups.

Similarly, cluster analysis represented four major groups for PAHs in the Segget River. The first group included BaA, BbF, Py, BgP, Fluo, InP, which are higher molecular weight PAHs with 4 to 5 rings. Five- and 6-ring PAHs were mostly found in road dust (Liu et al., 2007a; Ren et al., 2006) and vehicular emissions (Zuo et al., 2007). Group 2 was characterised by Phe and BaP. The research literature cited Phe as a tracer for coal combustion (Sofowote et al., 2008), while BaP is produced mostly during pyrolysis processes (Jung et al., 2010; Siddens et al., 2012). Based on field investigations, the Segget River passes through Johor Bahru; therefore, the road traffic in the city and residential and industrial activities near the Segget River may be the main contributors to PAH pollution in the Segget River. The third major group mainly consisted of BkF and DBA. Previous studies suggested that DBA indicates PAH compounds emitted from diesel combustion (Harrison et al., 1996; Larsen & Baker, 2003). Motelay-Massei et al. (2005) reported that BkF is a fossil-fuel combustion marker. Therefore, it is reasonable to attribute this group to vehicular emission. Group 4 was characterised by low molecular weight PAHs with 2 to 3 rings, including Acy, Ace, Nap, Fl and Ant, which are abundant in petrogenic sources and mainly are a result of petroleum spills (Dobbins et al., 2006; Liu et al., 2009). HCA suggested that both petrogenic and pyrogenic sources including traffic emissions, coal combustion, biomass burning and petroleum spills were the major sources of PAH contamination in sediments from the Kim Kim River and Segget River.

In the past two decades, population as well as urbanisation in Malaysia has had continuous growth, which caused an increase in the number of vehicles and road traffic. Possible sources for combustion-derivative PAHs in the sediments from the Kim Kim and Segget Rivers could be attributed to vehicular and industrial emissions, which are transported into the study areas via long-range atmospheric transport. This is consistent with Okuda et al. (2002) and Omar et al. (2002, 2006), who reported road-traffic emissions as the main origin of PAHs in atmospheric aerosols in Kuala Lumpur, Malaysia.

In addition, biomass burning from Sumatra, Indonesia has a portion of combustionderivative PAHs in the study areas. He et al. (2010) reported higher level of PAHs in Singapore during the month of October 2006 compared to other months, especially two to three times at nighttime. Interestingly, satellite images showed hot spots in Sumatra Island in October, which implied large biomass burning. The high concentration of retene in October in Singapore's atmosphere was attributed to long-range atmospheric transportation of carbonaceous material originated from biomass combustion in Indonesia (He et al., 2010). This is consistent with Okuda et al. (2002), who demonstrated that the large-scale biomass burning in Indonesia caused haze episodes in Malaysia, with high levels of carbonaceous material containing PAHs. As the Johor State is relatively close to Indonesia, the same influence can be suggested for the Johor State. However, local wood-burning can also be introduced as an important PAH source in the Kim Kim and Segget Rivers. For example, Okuda et al. (2002) reported a high portion (25%-35%) of local wood burning to Malaysian atmospheric PAHs. In other studies the measured PAH concentrations in Kula Lumpur during a hazy day were reported many folds higher than those on clear days (Abas et al., 2004; Omar et al., 2002), indicating the impact of biomass burning to PAH Levels.

### **Toxic Potency and Ecological Risk Assessment of PAHs**

PAHs are widely distributed in diverse ecosystems, including freshwater and marine, and they have drawn significant attention due to their persistence and toxicity and mutagenic, teratogenic and carcinogenic effects. Sediment quality guidelines (SQGs) including effects range-low value (ERL), effects range-median value (ERM), probable effects level (PEL) and threshold effects level (TEL) (Long et al., 1995; Macdonald et al., 1996) are widely used for the purpose of ecological risk assessment of PAHs in aquatic ecosystems. The comparison between the measured concentrations of PAHs from sediments and the ERL, ERM, PEL and TEL values are listed in Table 2. The LMW PAHs, HMW PAHs and total PAH concentrations of sediment samples from the Kim Kim and Segget Rivers were below the ERL, ERM, PEL and TEL levels. It can be suggested that the ecological risk of PAHs was relatively low. However, PAH contamination of sediments from the study areas should be further evaluated for toxic potency assessment and ecosystem impairment due to rapid industrialisation, urbanisation and economy development in the region.

The ecological risk assessment technique of PAHs in marine and estuary surface sediments was also selected in our study (Long et al., 1995). The concentrations of effects range low (ERL) and effects range median (ERM) were applied to evaluate the ecological toxicity of individual PAH by some scholars (Mai et al., 2002). In addition, the quotient technique of average ERM was a complex manner of quantitative prediction for joint toxicity of pollutants in marine and estuary sediments. In the following equations,

$$ERM-Q = \frac{C_i}{ERM_i}$$
(1)

$$M-ERM-Q = \frac{\sum ERM-Q}{n}$$
(2)

where, C<sub>i</sub> represents the measured concentration of given PAHs; ERM-Q is the risk quotient of ERM and M-ERM-Q stands for average risk quotients of ERM concentrations. When

M-ERM-Q is not 0.10, there rarely is observable toxicity to organisms (biological risk chance was less than 10%); when it is within 0.11-0.50, the possibility of ecological risk increases to 30% with low toxicity; when M-ERM-Q is between 0.51-1.50, the probability of ecological risk increases to 50% with high toxicity; when it is more than 1.50, the probability of ecological risk increases to 75% with higher toxicity (Long & MacDonald, 1998). The results indicated that values of M-ERM-Q in all sediment samples from the Kim Kim and Segget Rivers were lower than 0.1, which implied low probability (9%) of ecological effects.

## Human Health Risk Assessment

The toxicity of a PAH compound is usually expressed by its BaP equivalent concentration  $(BaP_{eq})$ , and the toxicity equivalency factors (TEFs), proposed by Nisbet and LaGoy (1992). BaP is the most toxic PAH among all known potentially carcinogenic PAHs; hence, it is used as the reference chemical and assigned a value of 1 in the TEF system (Nisbet & LaGoy, 1992; Pufulete et al., 2004). The TEF values of other PAHs was calculated based on their carcinogenic level in comparison to that of BaP (Pufulete et al., 2004). The total BaPeq in sediment samples was calculated according to Eq. 3,

$$Total BaP_{eq} = \sum (C_i \times TEF_i) \tag{3}$$

where,  $BaP_{eq}$  is the equivalent BaP concentration of PAHs, Ci is the concentration of PAHi and TEFi is the toxic equivalency factor of individual PAHi (Table 2). Among 16 PAH compounds, seven PAHs, BaA, Chr, BaP, BbF, BkF, InP and DBA, have high toxic and carcinogenic effects. The potential toxicity of the sediment samples was then assessed using the toxic equivalent quotient (TEQ<sup>carc</sup>) for seven carcinogenic PAHs calculated according to the following equation (Keshavarzifard et al., 2017c; Tian et al., 2013):

$$TEQ^{carc} = \sum (C_i \times TEF_i) \tag{4}$$

where,  $C_i$  is the concentration of an individual carcinogenic PAH (ng g<sup>-1</sup>) and TEFi is the toxic factor of this carcinogenic PAH relative to BaP.

The BaP<sub>eq</sub> of total PAHs in collected sediment samples from the Kim Kim River and the Segget River ranged from 4.65 to 37.98 ng g<sup>-1</sup> and 37.17 to 123.03 ng g<sup>-1</sup>, respectively (Table 4), indicating a relatively low level of BaP<sub>eq</sub>. Total TEQ<sup>carc</sup> in the Kim Kim River ranged from 4.44 to 37.66 ng g<sup>-1</sup> -BaP<sub>eq</sub>, with a mean concentration of 17.01 ng g<sup>-1</sup> -BaP<sub>eq</sub>. In addition, the sediment samples from the Segget River (TEQ<sup>carc</sup> = 36.47 to 121.68 ng g<sup>-1</sup> -BaP<sub>eq</sub>, with a mean concentration of 90.64 ng g<sup>-1</sup> -BaP<sub>eq</sub>) contained slightly higher levels of total TEQ<sup>carc</sup> than those from the Kim Kim River.

| Parameter                  |          | Kim Kim Riv | ver      | Segget River |          |          |  |
|----------------------------|----------|-------------|----------|--------------|----------|----------|--|
|                            | S1       | S2          | S3       | S1           | S2       | S3       |  |
| M-ERM-Q                    | 0.018    | 0.010       | 0.005    | 0.024        | 0.032    | 0.025    |  |
| Total BaP <sub>eq</sub>    | 10.08    | 37.98       | 4.65     | 123.03       | 37.17    | 114.26   |  |
| TEQ <sup>car</sup>         | 8.94     | 37.66       | 4.44     | 121.68       | 36.47    | 113.78   |  |
| Cancer risking             | 2.26E-04 | 1.24E-04    | 5.94E-05 | 3.45E-04     | 2.69E-04 | 2.06E-04 |  |
| Cancer risk <sub>der</sub> | 1.17E-04 | 6.41E-05    | 3.09E-05 | 1.79E-04     | 1.39E-04 | 1.07E-04 |  |

| Table 4   |    |
|---|----|
| Estimated ecological and human health risk caused by PAH contaminated sedimer | ıt |

In comparison, TEQ<sup>carc</sup> values in sediments of the Kim Kim and Segget Rivers were lower than those of other areas reported in earlier studies (Table 5). The low BaPeq concentrations suggest potentially low carcinogenicity for both the Kim Kim and Segget Rivers. The contribution of each carcinogenic PAH to the toxic equivalent quotient of sediments in the study area varied according to the following order:

The Kim Kim River: BaP (60.91%) > DBA (19.22%) > BaA (9.42%) > BbF (5.27%) > InP (2.94%) > BkF (2.07%) > Chr (0.17%)

The Segget River: BaP (61.14%) > DBA (29.34%) > BkF (3.03%) > InP (2.81%) > BaA (1.88%) > BbF (1.73%) > Chr (0.07%).

 Table 5

 The toxic equivalent quotient (TEQ<sup>carc</sup>) in sediment from different locations around the world

| Location                  | TEQ <sup>carc</sup> (ng g <sup>-1</sup> -BaP <sub>eq</sub> ) | References             |
|---------------------------|--|------------------------|
| Naples Harbour, Italy     | 2-4723   | Sprovieri et al., 2007 |
| Kaohsiung Harbour, Taiwan | 3.9-1970   | Chen et al., 2013      |
| Meiliang Bay, China       | 94 to 856  | Qiao et al., 2006      |
| Barents Sea, Russia       | 18-300   | Savinov et al., 2003   |
| Langkawi Island, Malaysia | 76.3 to174.6   | Nasher et al., 2013    |

The results indicated that BaP and DBA had the highest portion of carcinogenic PAHs in sediment from both the Kim Kim and Segget Rivers.

Generally, there are pathways (i.e. ingestion and dermal contact) for humans to be exposed to PAHs via contaminated sediments. The assumption is that ingestion and dermal contact are more important ways. Therefore, the health risk assessments were determined based on the exposure factors and were calculated by assuming the daily intake, exposure time and skin contact (Keshavarzifard et al., 2017c). The health risk assessment through the ingestion and the dermal absorption pathways from sediments was calculated using the following equations:

$$Cancer Risk_{ingest} = \frac{C_s \times IngR \times EF \times ED}{BW \times At} \times CF \times SFO$$
(5)

$$Cancer Risk_{dermal} = \frac{C_s \times SA \times AF \times ABS \times EF \times ED}{BW \times At} \times CF \times SFO$$
(6)

where, Cancer Risk<sub>ingest</sub> is cancer risk through ingestion of sediment; Cs is the concentration of PAH compound; IngR is the ingestion rate: 100 mg day<sup>-1</sup>; EF is the exposure frequency: 350 days year<sup>-1</sup>; ED is the exposure duration: 70 years; BW is the body weight: 70 kg; At is the average day: 25,550 days; CF is the unit conversion factor:  $10^{-6}$  kg mg<sup>-1</sup>; SFO is the oral slope factor: 7.3 mg (kg day)<sup>-1</sup>; Cancer Risk<sub>dermal</sub> is cancer risk through the dermal pathway of sediment; SA is the exposed skin surface area: 5700 cm<sup>2</sup>; AF is the adherence factor from the sediment to skin: 0.07 mg cm<sup>-2</sup>; and ABS is the dermal absorption from the sediment: 0.13. Due to different cancer risk ranges, the characteristics of cancer risk have been qualitatively categorised as  $\leq 10^{-6}$  (very low risk), from  $10^{-6} < to < 10^{-4}$  (low risk), from  $\leq 10^{-4}$  to  $< 10^{-3}$  (moderate risk), from  $10^{-3} \leq to < 10^{-1}$  (high risk) and  $\geq 10^{-1}$  (very high risk) (Man et al., 2013).

The results showed that Cancer Risk<sub>ingest</sub> for sediment samples from Station 3 of the Kim Kim River was between 10<sup>-6</sup> and 10<sup>-4</sup>, indicating low risk from this station, while for Stations 1 and 2 of the Kim Kim River and all stations of the Segget River, it was from  $\leq 10^{-4}$  to  $<10^{-3}$  (Table 4), implying moderate risk. The results demonstrated that Cancer Risk<sub>dermal</sub> for sediments from Stations 2 and 3 of the Kim Kim River was between 10<sup>-6</sup> and 10<sup>-4</sup>, indicating low risk level (Table 4). The Cancer Risk<sub>dermal</sub> for Station 1 of the Kim Kim River and all stations of the Segget River were between 10<sup>-4</sup> and 10<sup>-3</sup>, indicating moderate risk. Therefore, probabilistic health risk to humans via ingestion and dermal pathways from sediments of the Kim Kim and Segget Rivers can be categorised as low-to-moderate risk. The highest cancer risk occurred near Station 1 of both the Kim Kim River and the Segget River, which were near the coast. Therefore, people who live and work on the shore would likely have a higher risk of getting cancer.

### CONCLUSION

The data from this study elucidated the 16 EPA PAHs contamination features in surface sediments from the Kim Kim River and Segget River, Peninsular Malaysia. The total PAH concentrations ranged from 95.17 to 361.24, with a mean value of 218.1 ng g<sup>-1</sup> dw in sediments from the Kim Kim River and 330.09 to 552.76 with a mean value of 437.5 ng g<sup>-1</sup> dw in sediments from the Segget River. The PAH concentrations can be classified as low to moderate in the Kim Kim River and moderate to the level of pollution in the Segget River. The higher concentrations of PAHs in the Segget River can be attributed to the heavy industrial activities and road traffic in Johor City and nearby areas. PAH molecular indices and HCA were applied to determine the possible sources of PAHs. The results indicated both petrogenic and pyrogenic input with significant dominance of pyrogenic PAHs. The concentrations of LMW, HMW and total PAHs were compared with SQGs to assess the potential ecological effects of the sedimentary PAHs in the study areas. The results indicated minimum adverse ecological effect from PAHs. The results of potential toxicity assessment including M-ERM-Q, total BaP<sub>eq</sub>, and TEQ<sup>earc</sup> implied low probability of ecological effects in the Kim Kim and Segget Rivers. The human health risk of PAH compounds in the Kim Kim and Segget Rivers through ingestion and dermal

contact of sediments was evaluated; the result was low-to-moderate risk from ingestion and dermal contact.

## ACKNOWLEDGEMENT

This research was funded by the Inisiatif Putra Berkumpulan Grant (IPB) awarded by Universiti Putra Malaysia (Grant No. 9412401).

### REFERENCES

- Abas, M. R. B., Rahman, N. A., Omar, N. Y. M., Maah, M. J., Samah, A. A., Oros, D. R., ... & Simoneit, B. R. (2004). Organic composition of aerosol particulate matter during a haze episode in Kuala Lumpur, Malaysia. *Atmospheric Environment*, 38(25), 4223-4241. doi:10.1016/j.atmosenv.2004.01.048
- Abdo Alkhadher, S. A., Zakaria, M. P., Yusoff, F. M., Kannan, N., Suratman, S., Magam, S. M., ... & Sani, M. S. A. (2016). Distribution and sources of linear alkyl benzenes (LABs) in surface sediments from Johor Bahru Coast and the Kim Kim River, Malaysia. *Environmental Forensics*, 17(1), 36-47. doi:10.1080/15275922.2015.1091405
- Aldarondo-Torres, J. X., Samara, F., Mansilla-Rivera, I., Aga, D. S., & Rodríguez-Sierra, C. J. (2010). Trace metals, PAHs, and PCBs in sediments from the Jobos Bay area in Puerto Rico. *Marine Pollution Bulletin*, 60(8), 1350-1358. doi:10.1016/j.marpolbul.2010.06.006
- Alkhadher, S. A. A., Zakaria, M. P., Yusoff, F. M., Kannan, N., Suratman, S., Keshavarzifard, M., ... & Sani, M. S. A. (2015). Baseline distribution and sources of linear alkyl benzenes (LABs) in surface sediments from Brunei Bay, Brunei. *Marine Pollution Bulletin*, 101(1), 397-403. doi:10.1016/j. marpolbul.2015.10.011
- Araghi, P. E., Bastami, K. D., & Rahmanpoor, S. (2014). Distribution and sources of polycyclic aromatic hydrocarbons in the surface sediments of Gorgan Bay, Caspian Sea. *Marine Pollution Bulletin*, 89(1), 494-498. doi:10.1016/j.marpolbul.2013.12.001
- Bakhtiari, A. R., Zakaria, M. P., Yaziz, M. I., Lajis, M. N. H., Bi, X., & Rahim, M. C. A. (2009). Vertical distribution and source identification of polycyclic aromatic hydrocarbons in anoxic sediment cores of Chini Lake, Malaysia: Perylene as indicator of land plant-derived hydrocarbons. *Applied Geochemistry*, 24(9), 1777-1787. doi:10.1016/j.apgeochem.2009.05.008
- Baumard, P., Budzinski, H., Garrigues, P., Sorbe, J., Burgeot, T., & Bellocq, J. (1998). Concentrations of PAHs (polycyclic aromatic hydrocarbons) in various marine organisms in relation to those in sediments and to trophic level. *Marine Pollution Bulletin*, 36(12), 951-960. doi:10.1016/S0025-326X(98)00088-5
- Boonyatumanond, R., Wattayakorn, G., Togo, A., & Takada, H. (2006). Distribution and origins of polycyclic aromatic hydrocarbons (PAHs) in riverine, estuarine, and marine sediments in Thailand. *Marine Pollution Bulletin*, 52(8), 942-956. doi:10.1016/j.marpolbul.2005.12.015
- Bouloubassi, I., Roussiez, V., Azzoug, M., & Lorre, A. (2012). Sources, dispersal pathways and mass budget of sedimentary polycyclic aromatic hydrocarbons (PAH) in the NW Mediterranean margin, Gulf of Lions. *Marine Chemistry* 142, 18-28. doi:10.1016/j.marchem.2012.07.003
- Budzinski, H., Jones, I., Bellocq, J., Pierard, C., & Garrigues, P. (1997). Evaluation of sediment contamination by polycyclic aromatic hydrocarbons in the Gironde estuary. *Marine Chemistry* 58(1-2), 85-97. doi:10.1016/S0304-4203(97)00028-5

- Cao, B., Nagarajan, K., & Loh, K. C. (2009). Biodegradation of aromatic compounds: Current status and opportunities for biomolecular approaches. *Applied Microbiology and Biotechnology* 85(2), 207-228. doi:10.1007/s00253-009-2192-4
- Chen, C. F., Chen, C. W., Dong, C. D., & Kao, C. M. (2013). Assessment of toxicity of polycyclic aromatic hydrocarbons in sediments of Kaohsiung Harbor, Taiwan. *Science of the Total Environment* 463, 1174-1181.
- Dobbins, R. A., Fletcher, R. A., Benner, B. A., & Hoef, T. S. (2006). Polycyclic aromatic hydrocarbons in flames, in diesel fuels, and in diesel emissions. *Combustion and Flame 144*(4), 773-781. doi:10.1016/j. combustflame.2005.09.008
- DOSM. (2014a). *Population and demography, report no. 4: Demographic indicators, Malaysia*. Malaysia: Department of Statistics Malaysia.
- DOSM. (2014b). *Population and demography, report No. 1: Intercensal mid-year population estimates.* Malaysia: Department of Statistics Malaysia.
- Guadalupe Meniconi, M. D. F., Gabardo, I. T., Carneiro, M. E. R., Barbanti, S. M., da Silva, G. C., & Massone, C. G. (2002). Brazilian Oil Spills Chemical Characterization--Case Studies. *Environmental Forensics*, 3(3-4), 303-321. doi:10.1080/713848377
- Gustafsson, O., & Gschwend, P. M. (1997). Soot as a strong partition medium for polycyclic aromatic hydrocarbons in aquatic systems. In ACS Symposium Series, 1997 (pp. 365-381). ACS Publications. doi:10.1021/bk-1997-0671.ch024
- Gustafsson, Ö., Haghseta, F., Chan, C., MacFarlane, J., & Gschwend, P. M. (1996). Quantification of the dilute sedimentary soot phase: Implications for PAH speciation and bioavailability. *Environmental Science and Technology*, 31(1), 203-209. doi:10.1021/es960317s
- Harrison, R. M., Smith, D., & Luhana, L. (1996). Source apportionment of atmospheric polycyclic aromatic hydrocarbons collected from an urban location in Birmingham, UK. *Environmental Science* and Technology, 30(3), 825-832. doi:10.1021/es950252d
- He, J., Zielinska, B., & Balasubramanian, R. (2010). Composition of semi-volatile organic compounds in the urban atmosphere of Singapore: Influence of biomass burning. *Atmospheric Chemistry and Physics*, 10(23), 11401-11413 doi:10.5194/acp-10-11401-2010.
- Hoffman, E. J., Mills, G. L., Latimer, J. S., & Quinn, J. G. (1984). Urban runoff as a source of polycyclic aromatic hydrocarbons to coastal waters. *Environmental Science and Technology*, 18(8), 580-587. doi:10.1021/es00126a003
- Irwin, R. (1997). *National park service environmental contaminants encyclopedia PAHs entry*. Colorado: National Park Service.
- Jenkins, B. M., Jones, A. D., Turn, S. Q., & Williams, R. B. (1996). Particle concentrations, gas-particle partitioning, and species intercorrelations for polycyclic aromatic hydrocarbons (PAH) emitted during biomass burning. *Atmospheric Environment*, 30(22), 3825-3835.
- Jung, K. H., Yan, B., Chillrud, S. N., Perera, F. P., Whyatt, R., Camann, D., ... & Miller, R. L. (2010). Assessment of benzo (a) pyrene-equivalent carcinogenicity and mutagenicity of residential indoor versus outdoor polycyclic aromatic hydrocarbons exposing young children in New York City. *International Journal of Environmental Research and Public Health*, 7(5), 1889-1900.

- Kanzari, F., Syakti, A., Asia, L., Malleret, L., Piram, A., Mille, G., & Doumenq, P. (2014). Distributions and sources of persistent organic pollutants (aliphatic hydrocarbons, PAHs, PCBs and pesticides) in surface sediments of an industrialized urban river (Huveaune), France. *Science of the Total Environment*, 478, 141-151. doi:10.1016/j.scitotenv.2014.01.065
- Kanzari, F., Syakti, A. D., Asia, L., Malleret, L., Mille, G., Jamoussi, B., ... & Doumenq, P. (2012). Aliphatic hydrocarbons, polycyclic aromatic hydrocarbons, polychlorinated biphenyls, organochlorine, and organophosphorous pesticides in surface sediments from the Arc river and the Berre lagoon, France. *Environmental Science and Pollution Research*, 19(2), 559-576 doi:10.1007/s11356-011-0582-5
- Karickhoff, S. W., & Brown, D. S. (1978). Paraquat sorption as a function of particle size in natural sediments. Journal of Environmental Quality, 7(2), 246-252. doi:10.2134/jeq1978.00472425000700020019x-
- Karickhoff, S. W., Brown, D. S., & Scott, T. A. (1979). Sorption of hydrophobic pollutants on natural sediments. *Water Research*, 13(3), 241-248 doi:10.1016/0043-1354(79)90201-X
- Keshavarzifard, M., & Zakaria, M. P. (2015). Polycyclic aromatic hydrocarbons (PAHs) contamination of surface sediments from Port Dickson, Malaysia: Distribution, sources and ecological risk assessment. *Environmental Forensics*, 16(4), 322-332. doi:10.1080/15275922.2015.1059392
- Keshavarzifard, M., Moore, F., Keshavarzi, B., & Sharifi, R. (2017a). Distribution, source apportionment and health risk assessment of polycyclic aromatic hydrocarbons (PAHs) in intertidal sediment of Asaluyeh, Persian Gulf. *Environmental Geochemistry and Health*, 1-15. doi:https://doi.org/10.1007/ s10653-017-0019-2
- Keshavarzifard, M., Moore, F., Keshavarzi, B., & Sharifi, R. (2017b). Polycyclic aromatic hydrocarbons (PAHs) in sediment and sea urchin (Echinometra mathaei) from the intertidal ecosystem of the northern Persian Gulf: Distribution, sources, and bioavailability. *Marine Pollution Bulletin*, 123(1-2), 373-380. doi:https://doi.org/10.1016/j.marpolbul.2017.09.008
- Keshavarzifard, M., Zakari, M. P., & Sharifi, R. (2017c). Ecotoxicological and health risk assessment of polycyclic aromatic hydrocarbons (PAHs) from consumption of short-neck clam (Paphia undulata), and contaminated sediment exposure, Malacca Strait, Malaysia. Archives of Environmental Contamination and Toxicology, 1-14. doi:10.1007/s00244-017-0410-0
- Keshavarzifard, M., Zakaria, M. P., & Hwai, T. S. (2017d). Bioavailability of polycyclic aromatic hydrocarbons (PAHs) to short-neck clam (Paphia undulata) from sediment matrices in mudflat areas of West coast of Peninsular Malaysia. *Environmental Geochemistry and Health*, 39(3), 591-610. doi:10.1007/s10653-016-9835-z
- Keshavarzifard, M., Zakaria, M. P., & Keshavarzifard, S. (2016). Evaluation of polycyclic aromatic hydrocarbons contamination in the sediments of the Johor Straits, Peninsular Malaysia. Polycyclic Aromatic Compounds, 1-16. doi:10.1080/10406638.2016.1257997
- Keshavarzifard, M., Zakaria, M. P., Hwai, T. S., Halimoon, N., Mustafa, S., Vaezzadeh, V., ... & Weiyun, C. (2014a). Polycyclic aromatic hydrocarbons (PAHs) in sediments from Prai and Malacca Rivers, Peninsular Malaysia. In *From sources to solution* (pp. 415-420). Springer. doi:10.1007/978-981-4560-70-2\_75

- Keshavarzifard, M., Zakaria, M. P., Hwai, T. S., Yusuff, F. M., & Mustafa, S. (2015). Distributions and source apportionment of sediment-associated polycyclic aromatic hydrocarbons (PAHs) and hopanes in rivers and estuaries of Peninsular Malaysia. *Environment Science and Pollution Research*, 22(12), 9424-9437. doi:10.1007/s11356-015-4093-7
- Keshavarzifard, M., Zakaria, M. P., Hwai, T. S., Mustafa, S., Vaezzadeh, V., Magam, S. M., ... & Abootalebi-Jahromi, F. (2014b). Baseline distributions and sources of polycyclic aromatic hydrocarbons (PAHs) in the surface sediments from the Prai and Malacca Rivers, Peninsular Malaysia. *Marine Pollution Bulletin*, 88(1), 366-372. doi:10.1016/j.marpolbul.2014.08.014
- Koh, C. H., Khim, J., Kannan, K., Villeneuve, D., Senthilkumar, K., & Giesy, J. (2004). Polychlorinated dibenzo-p-dioxins (PCDDs), dibenzofurans (PCDFs), biphenyls (PCBs), and polycyclic aromatic hydrocarbons (PAHs) and 2, 3, 7, 8–TCDD equivalents (TEQs) in sediment from the Hyeongsan River, Korea. *Environmental Pollution*, 132(3), 489-501. doi:10.1016/j.envpol.2004.05.001
- Koike, T., Koike, H., Kurumisawa, R., Ito, M., Sakurai, S., Togo, A., ... & Takada, H. (2012). Distribution, source identification, and historical trends of organic micropollutants in coastal sediment in Jakarta Bay, Indonesia. *Journal of Hazardous Materials*, 217, 208-216. doi:10.1016/j.jhazmat.2012.03.023
- Larsen, R. K., & Baker, J. E. (2003). Source apportionment of polycyclic aromatic hydrocarbons in the urban atmosphere: A comparison of three methods. *Environmental Science and Technology*, 37(9), 1873-1881. doi: 10.1021/es0206184
- Li, C. K., & Kamens R. M. (1993). The use of polycyclic aromatic hydrocarbons as source signatures in receptor modeling. *Atmospheric Environment Part A General Topics*, 27(4), 523-532,
- Lipiatou, E., Tolosa, I., Simo, R., Bouloubassi, I., Dachs, J., Marti, S., ... & Albaiges, J. (1997). Mass budget and dynamics of polycyclic aromatic hydrocarbons in the Mediterranean Sea deep sea research Part II. *Topical Studies in Oceanography*, 44(3-4), 881-905. doi:10.1016/S0967-0645(96)00093-8
- Liu, M., Cheng, S. B., Ou, D. N., Hou, L. J., Gao, L., Wang, L. L., ... & Xu, S. Y. (2007a). Characterization, identification of road dust PAHs in central Shanghai areas, China. *Atmospheric Environment*, 41(38), 8785-8795 doi:10.1016/j.atmosenv.2007.07.059
- Liu, S., Tao, S., Liu, W., Liu, Y., Dou, H., Zhao, J., ... & Gao, Y. (2007b). Atmospheric polycyclic aromatic hydrocarbons in North China: A winter-time study. *Environmental Science and Technology*, 41(24), 8256-8261 doi:10.1021/es0716249
- Liu, Y., Chen, L., Huang, Q. H., Li, W. Y., Tang, Y. J., & Zhao, J. F. (2009). Source apportionment of polycyclic aromatic hydrocarbons (PAHs) in surface sediments of the Huangpu River, Shanghai, China. Science of the Total Environment, 407(8), 2931-2938. doi:10.1016/j.scitotenv.2008.12.046
- Long, E., & MacDonald, D. (1998). Recommended uses of empirically derived, sediment quality guidelines for marine and estuarine ecosystems. *Human and Ecological Risk Assessment, 4*(5), 1019-1039.
- Long, E. R., MacDonald, D. D., Smith, S. L., & Calder, F. D. (1995). Incidence of adverse biological effects within ranges of chemical concentrations in marine and estuarine sediments. *Environmental Management*, 19(1), 81-97. doi:10.1007/BF02472006
- Lye, K. H., & Eng, L. (1988). Environmental impact due to pollutant discharge in Johore Strait Towardsan: Integrated Management of Tropical Coastal Resources. In *ICLARM conference proceedings*. Manila.

- Macdonald, D. D., Carr, R. S., Calder, F. D., Long, E. R., & Ingersoll, C. G. (1996). Development and evaluation of sediment quality guidelines for Florida coastal waters. *Ecotoxicology*, 5(4), 253-278. doi:10.1007/BF00118995
- Maechler, M., Rousseeuw, P., Struyf, A., Hubert, M., & Hornik, K. (2012). Cluster: cluster analysis basics and extensions. *R package version*, 1(2), 56.
- Magam, S. M., Zakaria, M. P., Halimoon, N., Aris, A. Z., Kannan, N., Masood, N., ... & Sani, M. S. (2015). Evaluation of distribution and sources of sewage molecular marker (LABs) in selected rivers and estuaries of Peninsular Malaysia. *Environmental Science and Pollution Research*, 23(6), 5693-5704. doi:10.1007/s11356-015-5804-9
- Magi, E., Bianco, R., Ianni, C., & Di Carro, M. (2002). Distribution of polycyclic aromatic hydrocarbons in the sediments of the Adriatic Sea. *Environmental Pollution*, 119(1), 91-98. doi:10.1016/S0269-7491(01)00321-9
- Mai, B. X., Fu, J. M., Sheng, G. Y., Kang, Y. H., Lin, Z., Zhang, G., ... & Zeng, E. Y. (2002). Chlorinated and polycyclic aromatic hydrocarbons in riverine and estuarine sediments from Pearl River Delta, China. *Environmental Pollution*, 117(3), 457-474.
- Man, Y. B., Kang, Y., Wang, H. S., Lau, W., Li, H., Sun, X. L., ... & Wong, M. H. (2013). Cancer risk assessments of Hong Kong soils contaminated by polycyclic aromatic hydrocarbons. *Journal of Hazardous Materials*, 261, 770-776.
- Masood, N., Zakaria, M. P., Ali, M. M., Magam, S. M., Alkhadher, S., Keshavarzifard, M., ... & Hussein, M. A. (2014). Distribution of petroleum hydrocarbons in surface sediments from selected locations in Kuala Selangor River, Malaysia. In *From Sources to Solution* (pp. 351-356). Springer Singapore, Kuala Lumpur, Malaysia. doi:10.1007/978-981-4560-70-2\_64, 351–356
- Masood, N., Zakaria, M. P., Halimoon, N., Aris, A. Z., Magam, S. M., Kannan, N., ... & Alkhadher, S. A. A. (2016). Anthropogenic waste indicators (AWI) particularly PAHs and LABs in Malaysian sediments: Application of aquatic environment for identifying anthropogenic pollution. *Marine Pollution Bulletin*, 102(1), 160-175. doi:10.1016/j.marpolbul.2015.11.032
- McGroddy, S. E., & Farrington, J. W. (1995). Sediment porewater partitioning of polycyclic aromatic hydrocarbons in three cores from Boston Harbor, Massachusetts. *Environmental Science and Technology*, 29(6), 1542-1550. doi:10.1021/es00006a016
- Medeiros, P. M., Bícego, M. C., Castelao, R. M., Del Rosso, C., Fillmann, G., & Zamboni, A. J. (2005). Natural and anthropogenic hydrocarbon inputs to sediments of Patos Lagoon Estuary, Brazil. *Environment International*, 31(1), 77-87. doi:10.1016/j.envint.2004.07.001
- Miguel, A. H., & Pereira, P. A. (1989). Benzo (k) fluoranthene, benzo (ghi) perylene, and indeno (1, 2, 3-cd) pyrene: New tracers of automotive emissions in receptor modeling. *Aerosol Science and Technology*, 10(2), 292–295.
- Mirza, R., Mohammadi, M., Faghiri, I., Abedi, E., Fakhri, A., Azimi, A., & Zahed, M. A. (2014). Source identification of polycyclic aromatic hydrocarbons (PAHs) in sediment samples from the northern part of the Persian Gulf, Iran. *Environmental Monitoring and Assessment*, 186(11), 7387-7398. doi:10.1007/s10661-014-3935-y

- Motelay-Massei, A., Garban, B., Tiphagne-Larcher, K., Chevreuil, M., & Ollivon, D. (2006). Mass balance for polycyclic aromatic hydrocarbons in the urban watershed of Le Havre (France): Transport and fate of PAHs from the atmosphere to the outlet. *Water Research*, 40(10), 1995-2006. doi:10.1016/j. watres.2006.03.015
- Motelay-Massei, A., Harner, T., Shoeib, M., Diamond, M., Stern, G., & Rosenberg, B. (2005). Using passive air samplers to assess urban – Rural trends for persistent organic pollutants and polycyclic aromatic hydrocarbons. 2. Seasonal trends for PAHs, PCBs, and organochlorine pesticides. *Environmental Science and Technology*, 39(15), 5763-5773.
- Nasher, E., Heng, L. Y., Zakaria, Z., & Surif, S. (2013). Assessing the ecological risk of polycyclic aromatic hydrocarbons in sediments at Langkawi Island, Malaysia. *The Scientific World Journal 2013*.
- Neff, J. M. (1979). Polycyclic aromatic hydrocarbons in the aquatic environment. Sources, fates and biological effects. London: Applied Science Publishers Ltd. (15 A NEF):274
- Nelson, D., & Sommers, L. (1996). Total carbon, organic carbon and organic matter. In D. L. Sparks (Ed.), *Methods of soil analysis. Part 3: Chemical methods* (pp. 961-1010). Madison, WI: Soil Science Society of America.
- Nisbet, I. C., & LaGoy, P. K. (1992). Toxic equivalency factors (TEFs) for polycyclic aromatic hydrocarbons (PAHs). *Regulatory Toxicology and Pharmacology*, 16(3), 290-300.
- Notar, M., Leskovšek, H., & Faganeli, J. (2001). Composition, distribution and sources of polycyclic aromatic hydrocarbons in sediments of the Gulf of Trieste, Northern Adriatic Sea. *Marine Pollution Bulletin*, 42(1), 36-44. doi:10.1016/S0025-326X(00)00092-8
- Okuda, T., Kumata, H., Zakaria, M. P., Naraoka, H., Ishiwatari, R., & Takada, H. (2002). Source identification of Malaysian atmospheric polycyclic aromatic hydrocarbons nearby forest fires using molecular and isotopic compositions. *Atmospheric Environment*, 36(4), 611-618. doi:10.1016/S1352-2310(01)00506-4
- Omar, N. Y. M., Abas, M., Ketuly, K. A., & Tahir, N. M. (2002). Concentrations of PAHs in atmospheric particles (PM-10) and roadside soil particles collected in Kuala Lumpur, Malaysia. *Atmospheric Environment*, 36(2), 247-254. doi:10.1016/S1352-2310(01)00425-3
- Omar, N. Y. M., Mon, T. C., Rahman, N. A., & Abas, M. (2006). Distributions and health risks of polycyclic aromatic hydrocarbons (PAHs) in atmospheric aerosols of Kuala Lumpur, Malaysia. *Science* of the Total Environment, 369(1), 76-81. doi:10.1016/j.scitotenv.2006.04.032
- Oros, D. R., Ross, J. R., Spies, R. B., & Mumley T. (2007). Polycyclic aromatic hydrocarbon (PAH) contamination in San Francisco Bay: A 10-year retrospective of monitoring in an urbanized estuary. *Environmental Research 105*(1), 101-118. doi:10.1016/j.envres.2006.10.007
- Pereira, W. E., Hostettler, F. D., Luoma, S. N., van Geen, A., Fuller, C. C., & Anima, R. J. (1999). Sedimentary record of anthropogenic and biogenic polycyclic aromatic hydrocarbons in San Francisco Bay, California. *Marine Chemistry* 64(1), 99-113 doi:10.1016/S0304-4203(98)00087-5
- Pufulete, M., Battershill, J., Boobis, A., & Fielder, R. (2004). Approaches to carcinogenic risk assessment for polycyclic aromatic hydrocarbons: A UK perspective. *Regulatory Toxicology and Pharmacology*, 40(1), 54-66.

- Qian, X., Liang, B., Fu, W., Liu, X., & Cui, B. (2016). Polycyclic aromatic hydrocarbons (PAHs) in surface sediments from the intertidal zone of Bohai Bay, Northeast China: Spatial distribution, composition, sources and ecological risk assessment. *Marine Pollution Bulletin 112*(1), 349-358.
- Qiao, M., Wang, C., Huang, S., Wang, D., & Wang, Z. (2006). Composition, sources, and potential toxicological significance of PAHs in the surface sediments of the Meiliang Bay, Taihu Lake, China. *Environment International*, 32(1), 28-33.
- Ren, Y., Zhang, Q., & Chen, J. (2006). Distribution and source of polycyclic aromatic hydrocarbons (PAHs) on dust collected in Shanghai, People's Republic of China. *Bulletin of Environmental Contamination and Toxicology*, 76(3), 442-449. doi:10.1007/s00128-006-0941-y
- Savinov, V. M., Savinova, T. N., Matishov, G. G., Dahle, S., & Næs, K. (2003). Polycyclic aromatic hydrocarbons (PAHs) and organochlorines (OCs) in bottom sediments of the Guba Pechenga, Barents Sea, Russia. *Science of the Total Environment*, 306(1), 39-56.
- Sicre, M., Marty, J., Saliot, A., Aparicio, X., Grimalt, J., & Albaiges, J. (1987). Aliphatic and aromatic hydrocarbons in different sized aerosols over the Mediterranean Sea: occurrence and origin. *Atmospheric Environment (1967), 21*(10), 2247-2259. doi:10.1016/0004-6981(87)90356-8
- Siddall, R., Robotham, P., Gill, R., Pavlov, D., & Chuiko, G. (1994). Relationship between polycyclic aromatic hydrocarbon (PAH) concentrations in bottom sediments and liver tissue of bream (Abramis brama) in Rybinsk Reservoir, Russia. *Chemosphere, 29*(7), 1467-1476. doi:10.1016/0045-6535(94)90278-X
- Siddens, L. K., Larkin, A., Krueger, S. K., Bradfield, C. A., Waters, K. M., Tilton, S. C., ... & Williams, D. E. (2012). Polycyclic aromatic hydrocarbons as skin carcinogens: comparison of benzo [a] pyrene, dibenzo [def, p] chrysene and three environmental mixtures in the FVB/N mouse. *Toxicology and Applied Pharmacology*, 264(3), 377-386.
- Sofowote, U. M., McCarry, B. E., & Marvin, C. H. (2008). Source apportionment of PAH in Hamilton Harbour suspended sediments: Comparison of two factor analysis methods. *Environmental Science* and Technology, 42(16), 6007-6014.
- Sprovieri, M., Feo, M. L., Prevedello, L., Manta, D. S., Sammartino, S., Tamburrino, S., & Marsella, E. (2007). Heavy metals, polycyclic aromatic hydrocarbons and polychlorinated biphenyls in surface sediments of the Naples harbour (Southern Italy). *Chemosphere*, 67(5), 998-1009.
- Stout, S. A., Uhler, A. D., & Emsbo-Mattingly, S. D. (2004). Comparative evaluation of background anthropogenic hydrocarbons in surficial sediments from nine urban waterways. *Environmental Science* and Technology, 38(11), 2987-2994. doi:10.1021/es040327q
- Takada, H., Onda, T., Harada, M., & Ogura, N. (1991). Distribution and sources of polycyclic aromatic hydrocarbons (PAHs) in street dust from the Tokyo Metropolitan area. *Science of the Total Environment*, 107, 45-69. doi:10.1016/0048-9697(91)90249-E
- Thorsen, W. A., Cope, W. G., & Shea, D. (2004). Bioavailability of PAHs: Effects of soot carbon and PAH source. *Environmental Science and Technology*, *38*(7), 2029-2037. doi:10.1021/es0306056
- Tian, Y. Z., Li, W. H., Shi, G. L., Feng, Y. C., & Wang, Y. Q. (2013). Relationships between PAHs and PCBs, and quantitative source apportionment of PAHs toxicity in sediments from Fenhe reservoir and watershed. *Journal of Hazardous Materials*, 248, 89-96.

- Tsai, P., Hoenicke, R., Yee, D., Bamford, H. A., & Baker, J. E. (2002). Atmospheric concentrations and fluxes of organic compounds in the northern San Francisco Estuary. *Environmental Science and Technology*, 36(22), 4741-4747. doi:10.1021/es011470b
- Tung, C. Y., Ismail, R., & Jaafar, J. (2013). Passive sampling of polycyclic aromatic hydrocarbons in Johor Straits by Sol-gel Polydimethylsiloxane. *Jurnal Teknologi*, 62. doi:http://dx.doi.org/10.11113/ jt.v62.1890
- Ünlü, S., Alpar, B., Öztürk, K., & Vardar, D. (2010). Polycyclic aromatic hydrocarbons (PAHs) in the surficial sediments from Lake Iznik (Turkey): Spatial distributions and sources. *Bulletin of Environmental Contamination and Toxicology*, 85(6), 573-580. doi:10.1007/s00128-010-0134-6
- Vaezzadeh, V., Pauzi Zakaria, M., Tan Shau-Hwai, A., Zaiton Ibrahim, Z., Mustafa, S., Keshavarzifard, M., ... & Abdullah Abdo Alkhadher, S. (2015). Source type evaluation of polycyclic aromatic hydrocarbons (PAHs) in surface sediments from the Muar River and Pulau Merambong, Peninsular Malaysia. *Environmental Forensics 16*(2), 135-142. doi:10.1080/15275922.2015.1022839
- Vaezzadeh, V., Zakaria, M. P., Mustafa, S., Ibrahim, Z. Z., Shau-Hwai, A. T., Keshavarzifard, M., ... & Masood, N. (2014). Distribution of polycyclic aromatic hydrocarbons (PAHs) in sediment from Muar River and Pulau Merambong, Peninsular Malaysia. In *From sources to solution* (pp. 451-455). Springer Singapore, Kuala Lumpur, Malaysia. doi:10.1007/978-981-4560-70-2 81, 451-455
- Wang, X. C., Zhang, Y. X., & Chen, R. F. (2001). Distribution and partitioning of polycyclic aromatic hydrocarbons (PAHs) in different size fractions in sediments from Boston Harbor, United States. *Marine Pollution Bulletin* 42(11), 1139-1149. doi:10.1016/S0025-326X(01)00129-1
- Yang, H. H., Tsai, C. H., Chao, M. R., Su, Y. L., & Chien, S. M. (2006). Source identification and size distribution of atmospheric polycyclic aromatic hydrocarbons during rice straw burning period. *Atmospheric Environment*, 40(7), 1266-1274.
- Yunker, M. B., Macdonald, R. W., Vingarzan, R., Mitchell, R. H., Goyette, D., & Sylvestre, S. (2002). PAHs in the Fraser River basin: A critical appraisal of PAH ratios as indicators of PAH source and composition. *Organic Geochemistry* 33(4), 489-515. doi:10.1016/S0146-6380(02)00002-5
- Zakaria, M. P., Takada, H., Tsutsumi, S., Ohno, K., Yamada, J., Kouno, E., & Kumata, H. (2002). Distribution of polycyclic aromatic hydrocarbons (PAHs) in rivers and estuaries in Malaysia: A widespread input of petrogenic PAHs. *Environmental Science and Technology*, 36(9), 1907-1918. doi:10.1021/es011278+
- Zeng, S., Zeng, L., Dong, X., & Chen, J. (2013). Polycyclic aromatic hydrocarbons in river sediments from the western and southern catchments of the Bohai Sea, China: Toxicity assessment and source identification. *Environmental Monitoring and Assessment*, 185(5), 4291-4303. doi:10.1007/s10661-012-2869-5
- Zhang, Y., Dou, H., Chang, B., Wei, Z., Qiu, W., Liu, S., ... & Tao, S. (2008). Emission of polycyclic aromatic hydrocarbons from indoor straw burning and emission inventory updating in China. *Annals* of the New York Academy of Sciences, 1140(1), 218-227.
- Zuo, Q., Duan, Y., Yang, Y., Wang, X., & Tao, S. (2007). Source apportionment of polycyclic aromatic hydrocarbons in surface soil in Tianjin, China. *Environmental Pollution*, 147(2), 303-310. doi:10.1016/j.envpol.2006.05.029